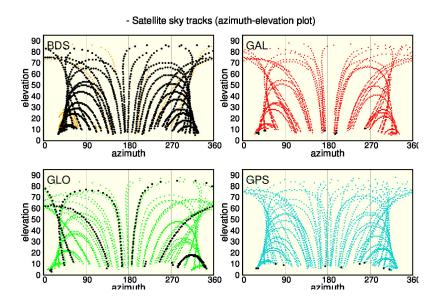
LAZK Daily observation Quality Control for 2023/02/13 30s plots

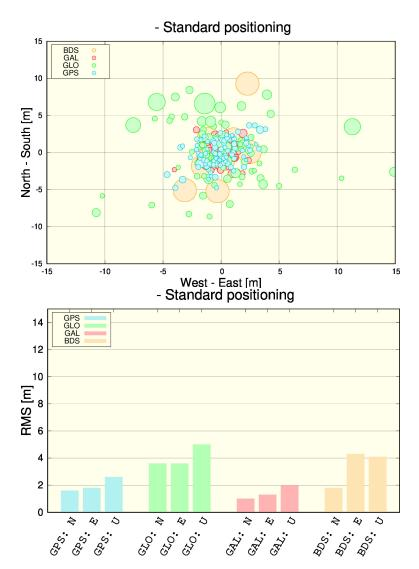
ARANZADI (Department of Applied Geodesy)

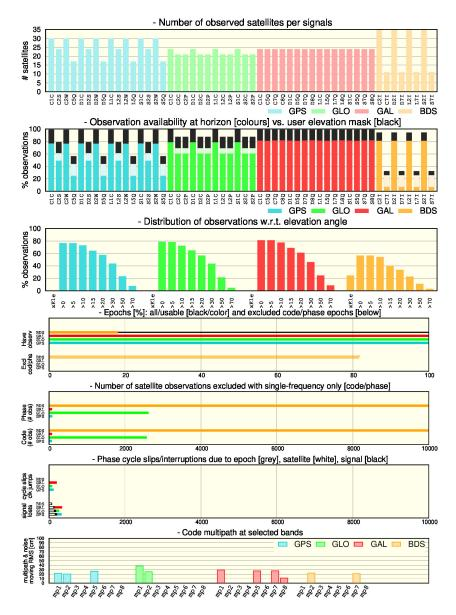
Prepared on 2023-02-15 15:33:21

1 Tracked satellites

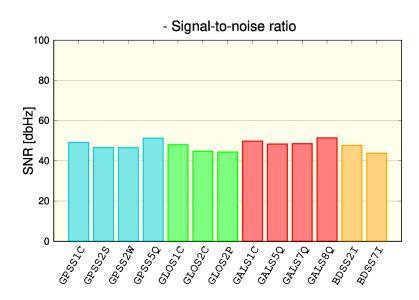


2 Standard Positioning

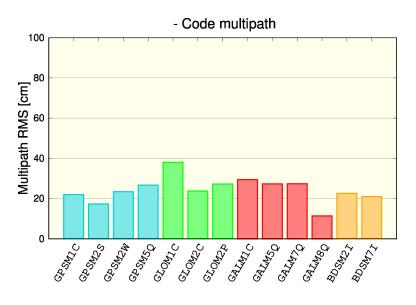




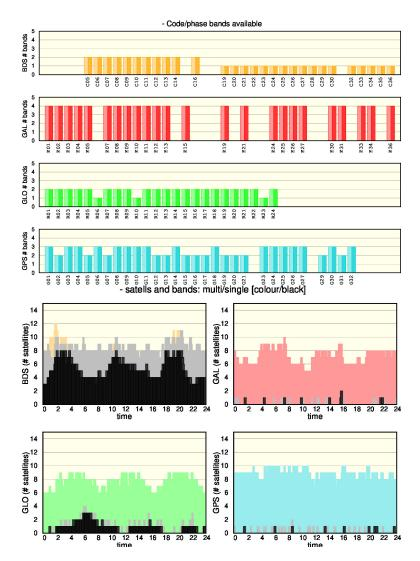
4 Signal to Noise Ratio (SNR)



5 Code multipath



6 Tracked signals



7 Plots for each Satellite and System

