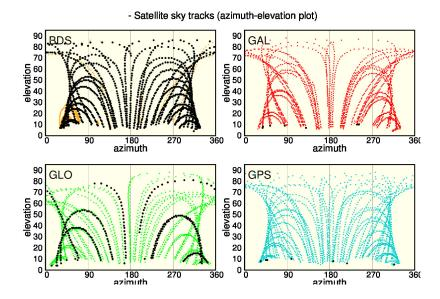
# LAZK Daily observation Quality Control for 2023/01/30~30s plots

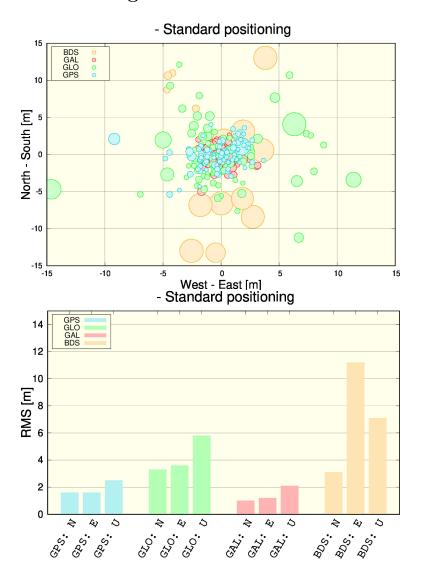
ARANZADI (Department of Applied Geodesy)

Prepared on 2023-02-01 15:30:53

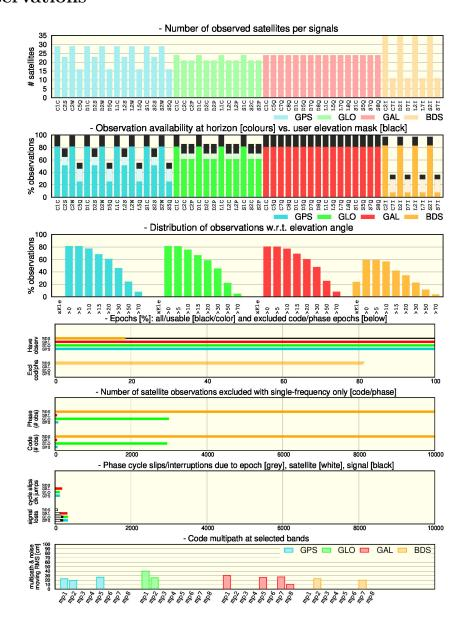
### 1 Tracked satellites



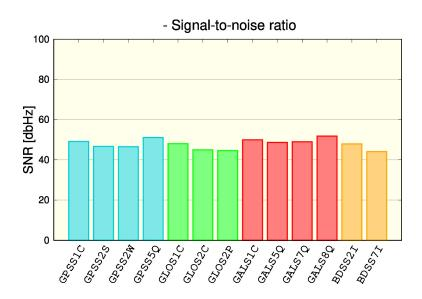
## 2 Standard Positioning



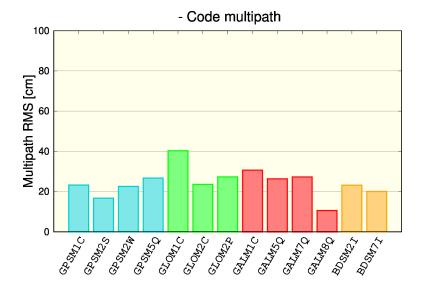
#### 3 Observations



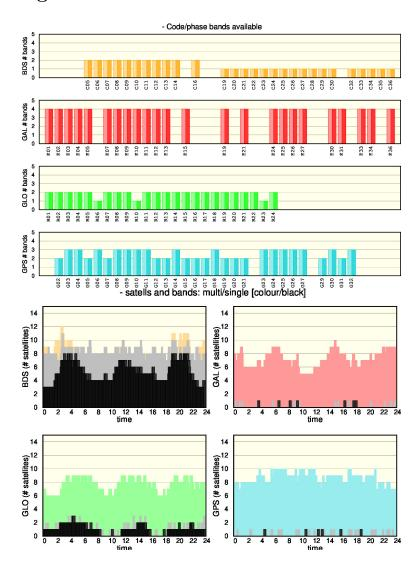
### 4 Signal to Noise Ratio (SNR)



### 5 Code multipath



### 6 Tracked signals



# 7 Plots for each Satellite and System

