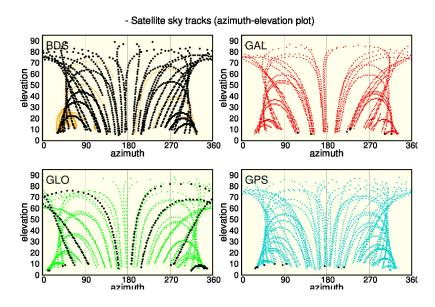
# LAZK Daily observation Quality Control for 2023/01/27 30s plots

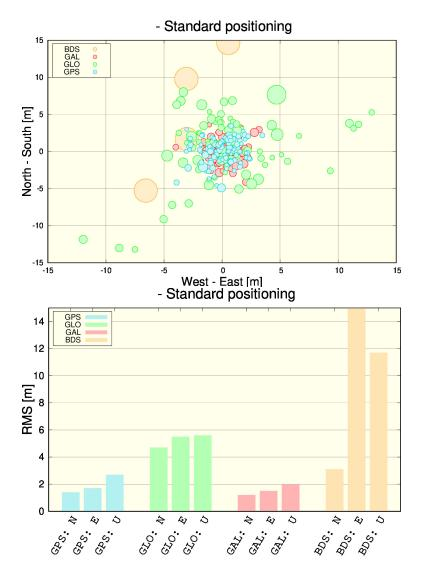
ARANZADI (Department of Applied Geodesy)

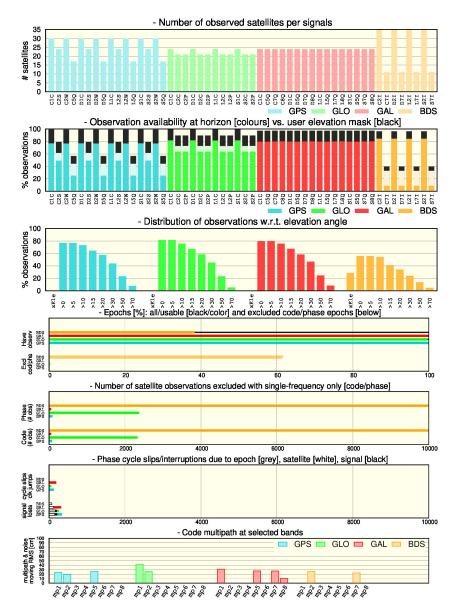
Prepared on 2023-01-29 15:30:17

#### 1 Tracked satellites

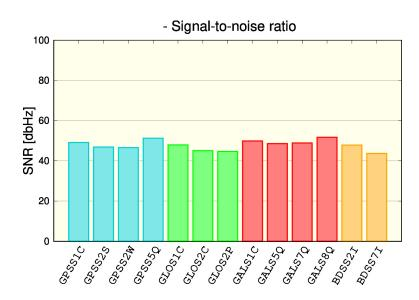


2 Standard Positioning

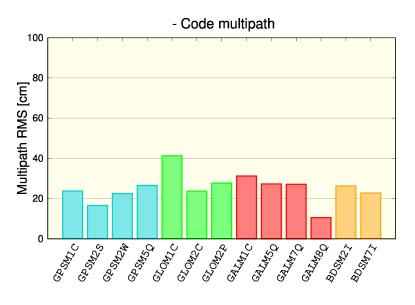




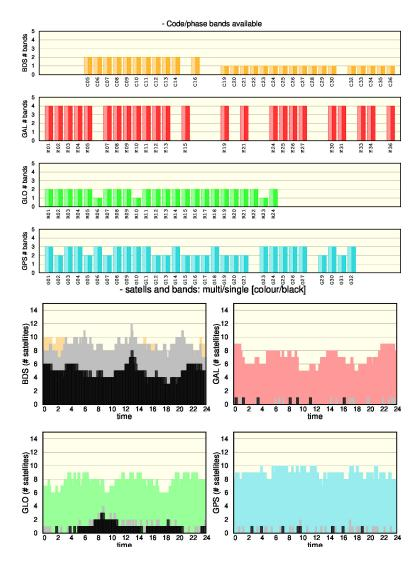
4 Signal to Noise Ratio (SNR)



#### 5 Code multipath



### 6 Tracked signals



## 7 Plots for each Satellite and System

