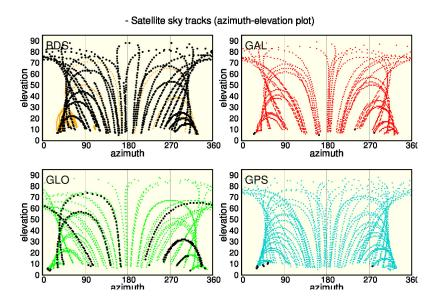
LAZK Daily observation Quality Control for 2023/01/13 30s plots

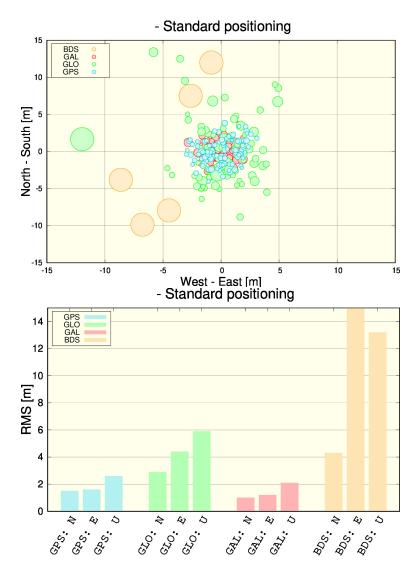
ARANZADI (Department of Applied Geodesy)

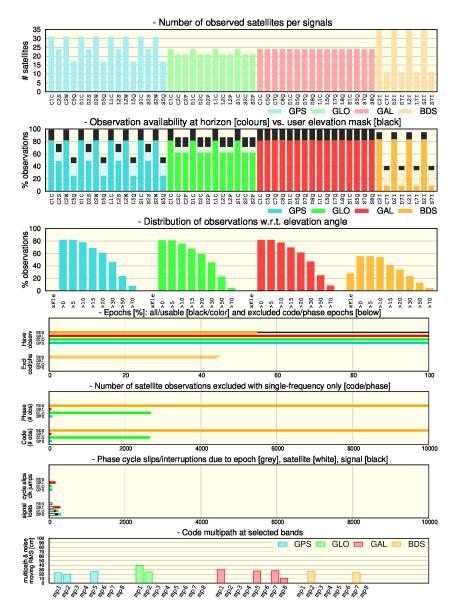
Prepared on 2023-01-15 17:32:35

1 Tracked satellites

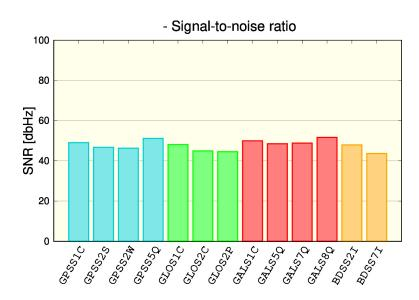


2 Standard Positioning

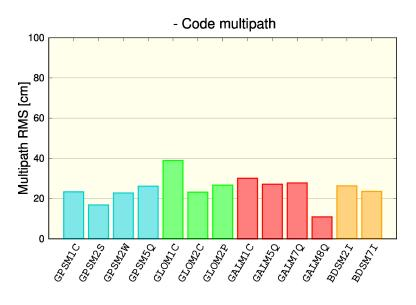




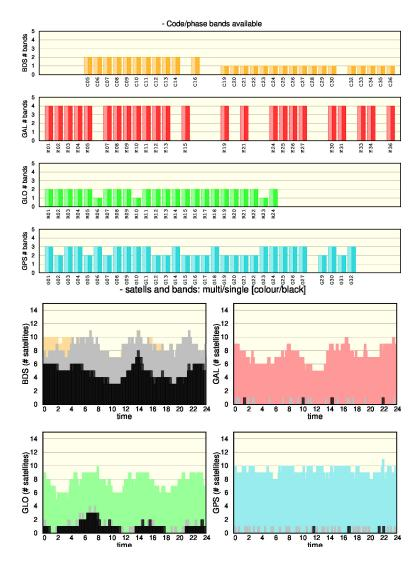
4 Signal to Noise Ratio (SNR)



5 Code multipath



6 Tracked signals



7 Plots for each Satellite and System

