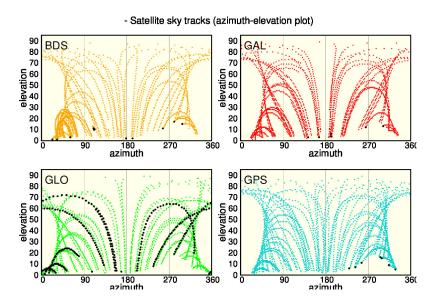
# GERN Daily observation Quality Control for 2023/02/10 30s plots

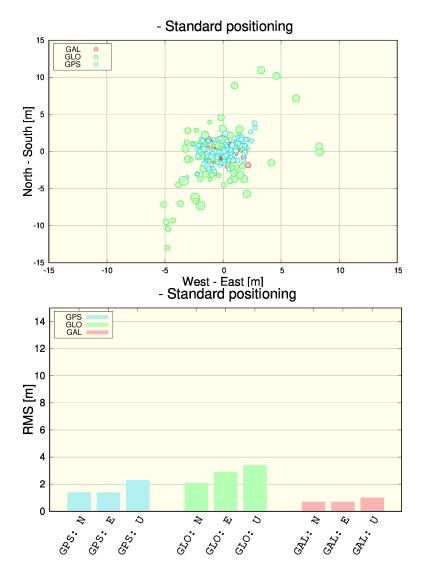
ARANZADI (Department of Applied Geodesy)

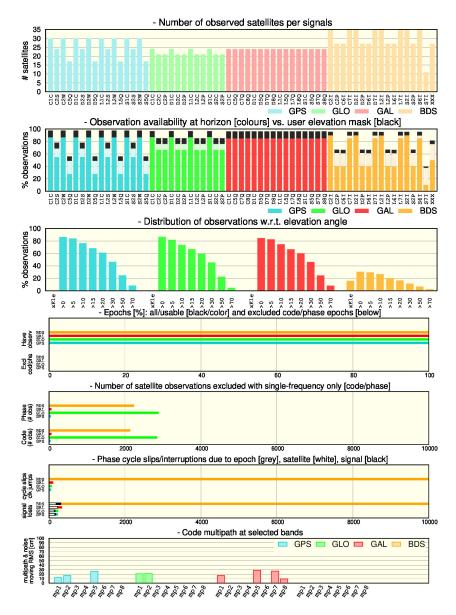
Prepared on 2023-02-12 15:24:43

## 1 Tracked satellites

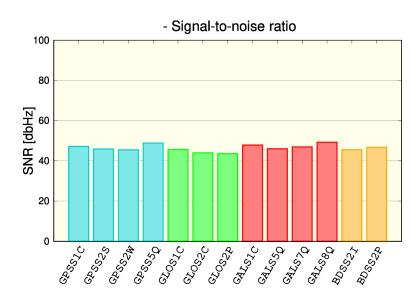


2 Standard Positioning

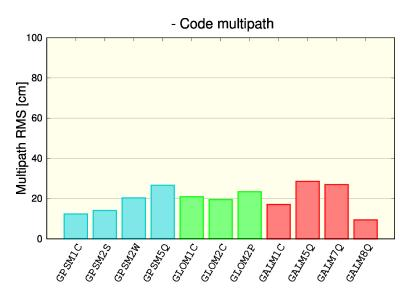




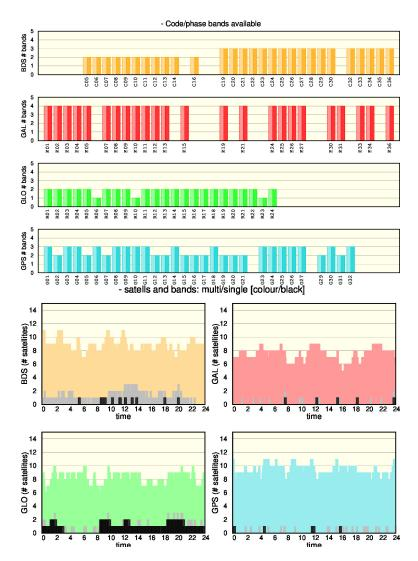
4 Signal to Noise Ratio (SNR)



#### 5 Code multipath



#### 6 Tracked signals



### 7 Plots for each Satellite and System

