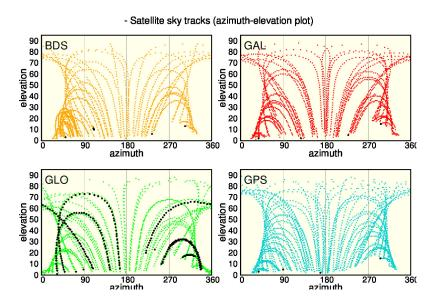
GERN Daily observation Quality Control for 2023/01/05 30s plots

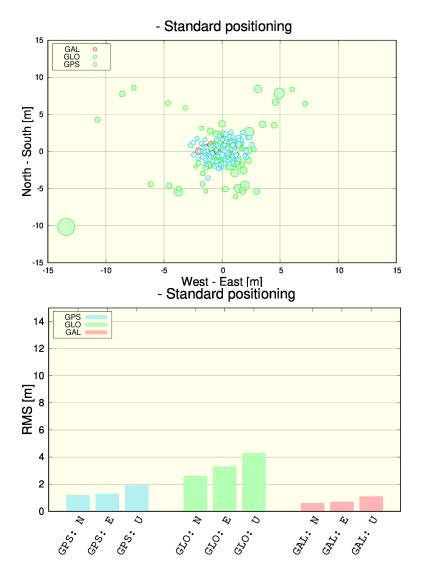
ARANZADI (Department of Applied Geodesy)

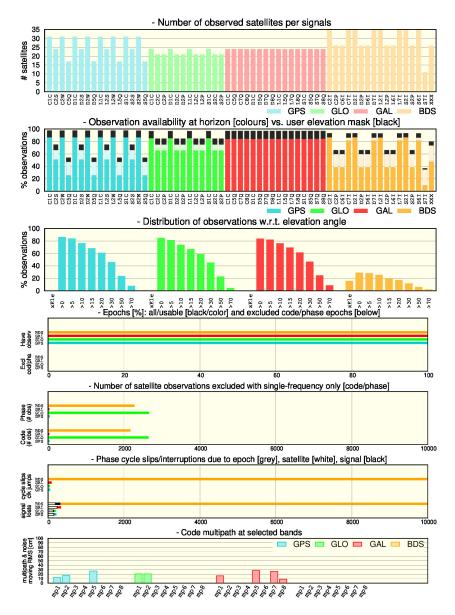
Prepared on 2023-01-07 17:30:43

1 Tracked satellites

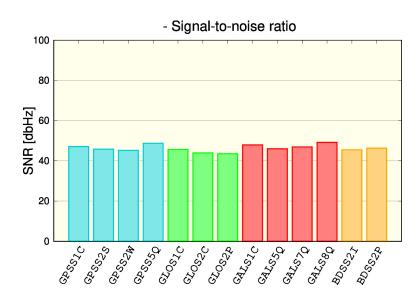


2 Standard Positioning

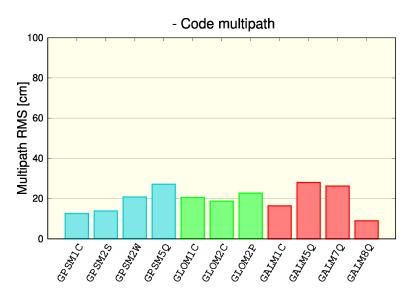




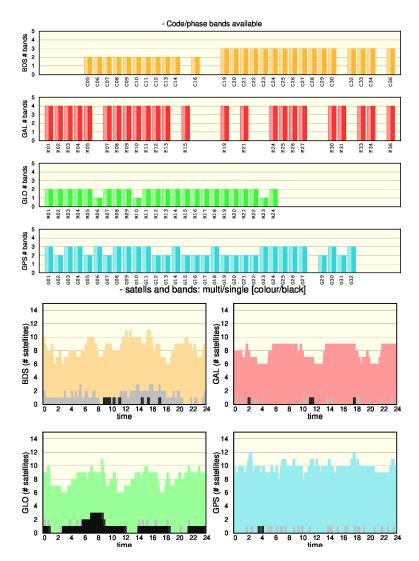
4 Signal to Noise Ratio (SNR)



5 Code multipath



6 Tracked signals



7 Plots for each Satellite and System

