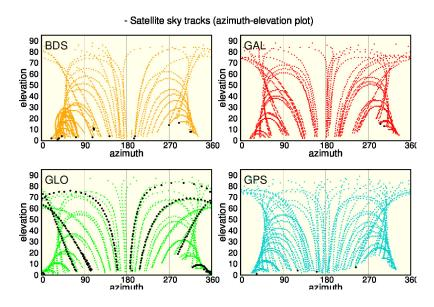
GERN Daily observation Quality Control for 2023/01/03 30s plots

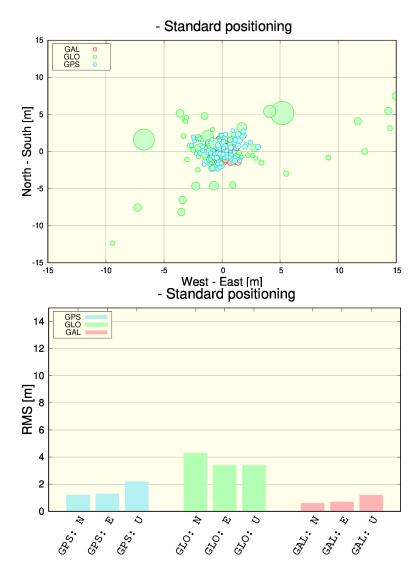
ARANZADI (Department of Applied Geodesy)

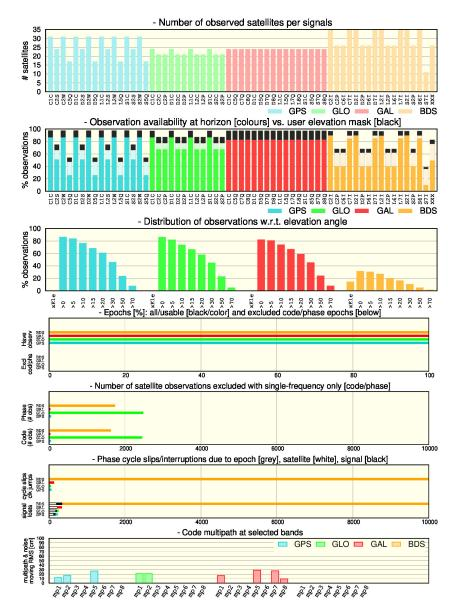
Prepared on 2023-01-05 17:51:05

1 Tracked satellites

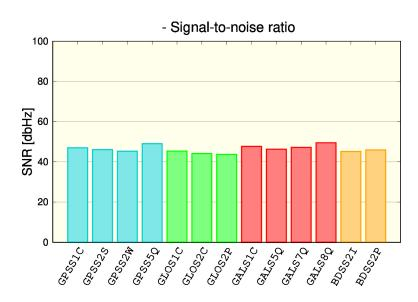


2 Standard Positioning

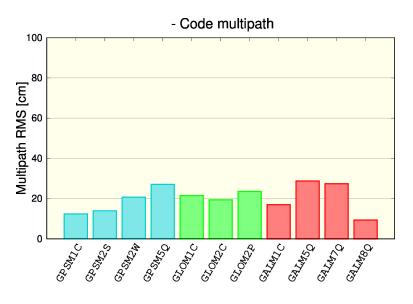




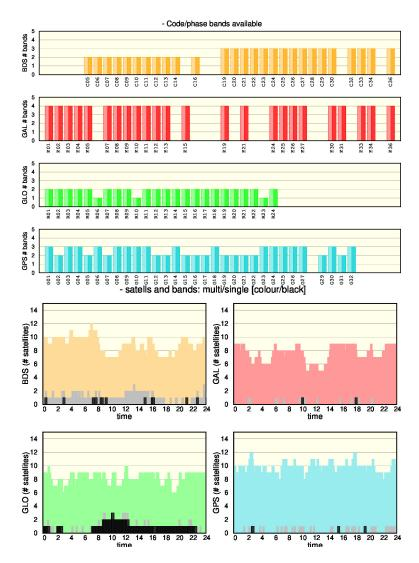
4 Signal to Noise Ratio (SNR)



5 Code multipath



6 Tracked signals



7 Plots for each Satellite and System

