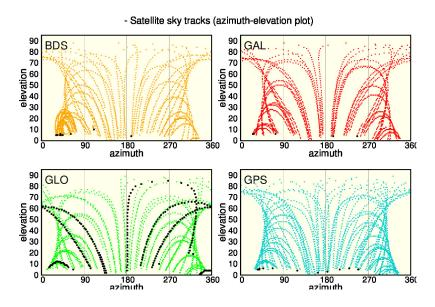
# BRZR Daily observation Quality Control for 2023/02/03 30s plots

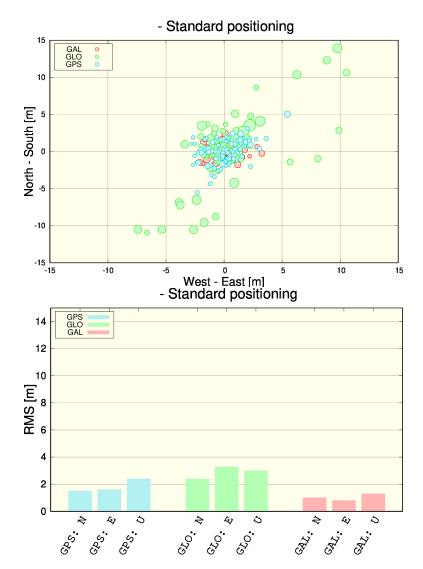
ARANZADI (Department of Applied Geodesy)

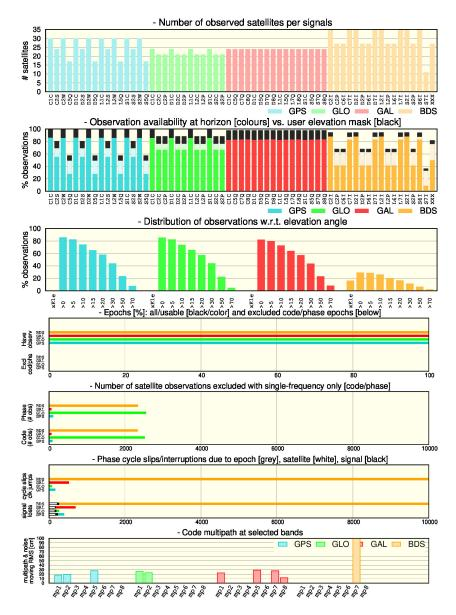
Prepared on 2023-02-05 15:26:05

#### 1 Tracked satellites

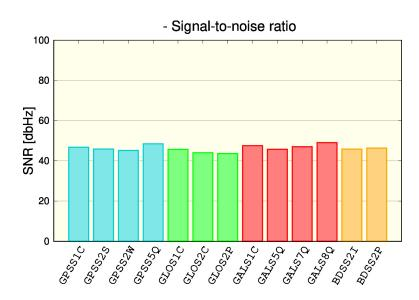


2 Standard Positioning

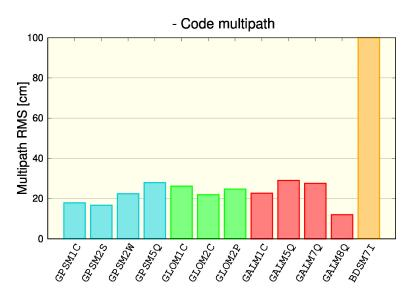




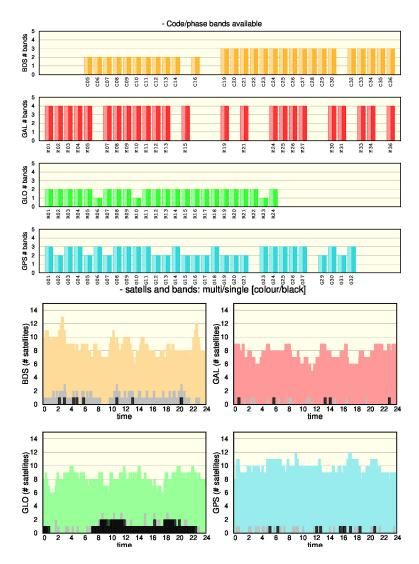
4 Signal to Noise Ratio (SNR)



#### 5 Code multipath



### 6 Tracked signals



## 7 Plots for each Satellite and System

