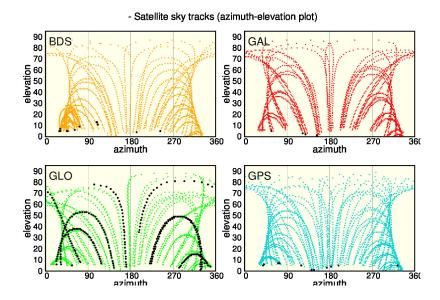
# BRZR Daily observation Quality Control for 2023/01/30~30s plots

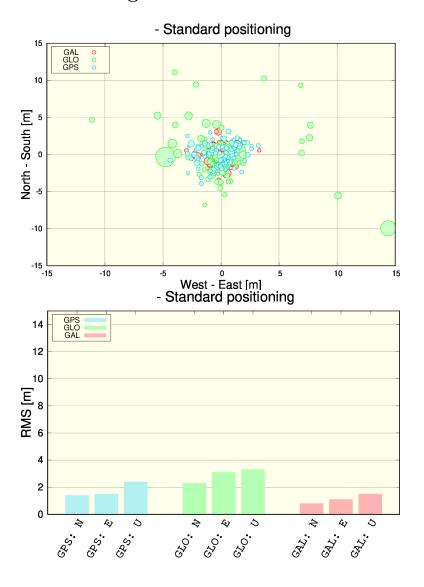
ARANZADI (Department of Applied Geodesy)

Prepared on 2023-02-01 15:30:52

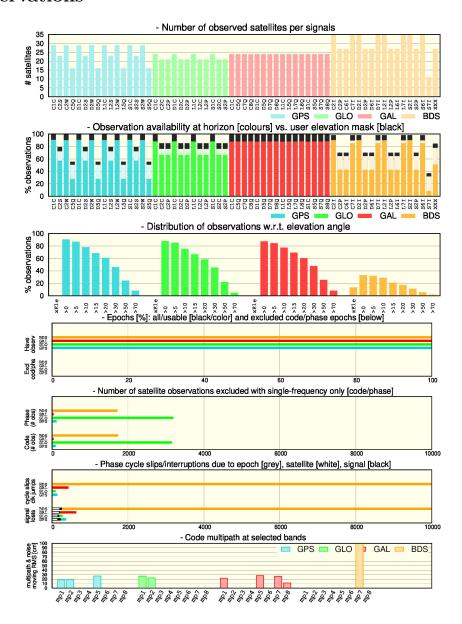
#### 1 Tracked satellites



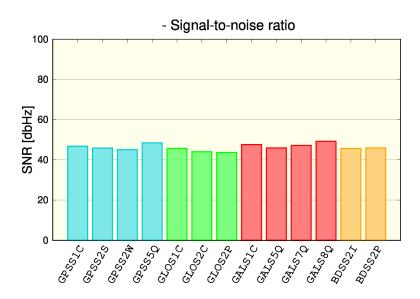
### 2 Standard Positioning



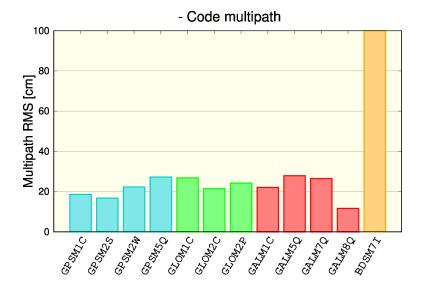
#### 3 Observations



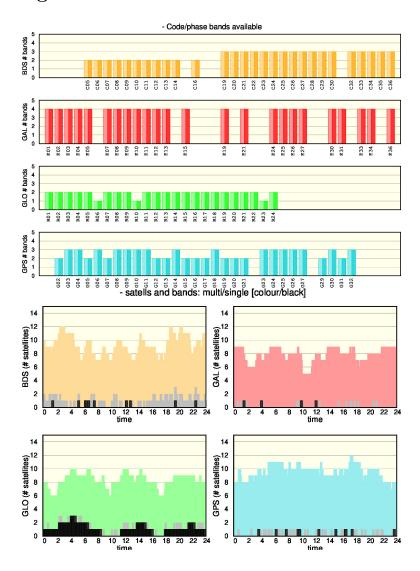
#### 4 Signal to Noise Ratio (SNR)



#### 5 Code multipath



#### 6 Tracked signals



## 7 Plots for each Satellite and System

