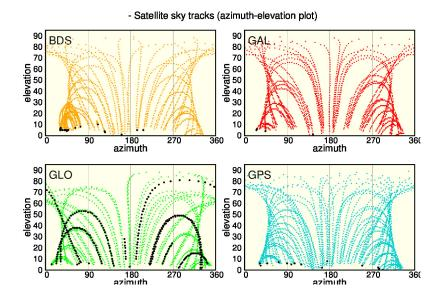
# BRZR Daily observation Quality Control for 2023/01/06 30s plots

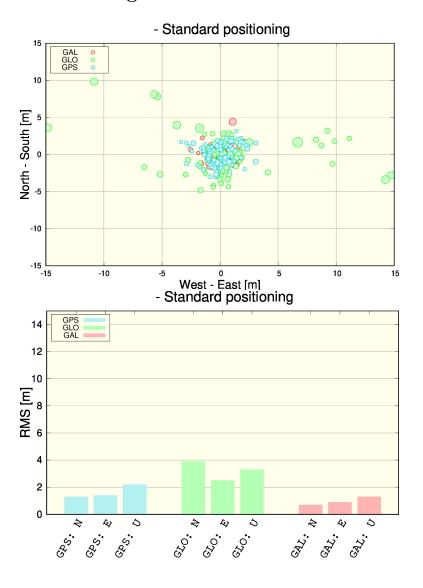
ARANZADI (Department of Applied Geodesy)

Prepared on 2023-01-08 17:35:27

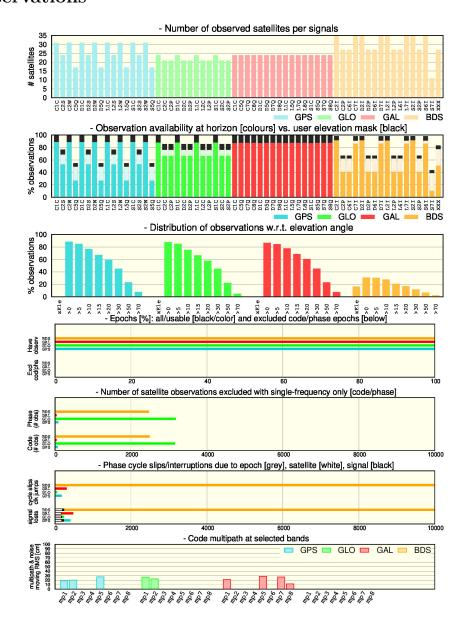
#### 1 Tracked satellites



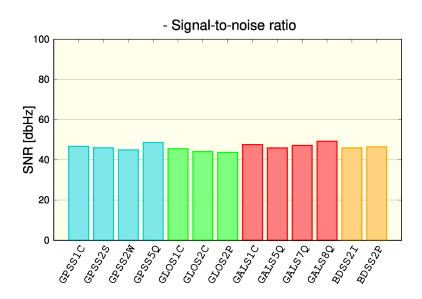
## 2 Standard Positioning



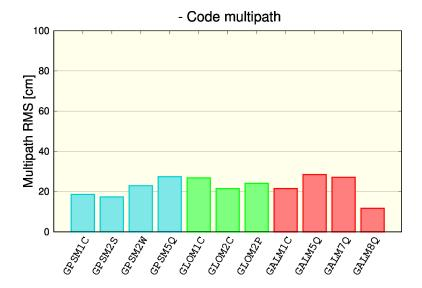
#### 3 Observations



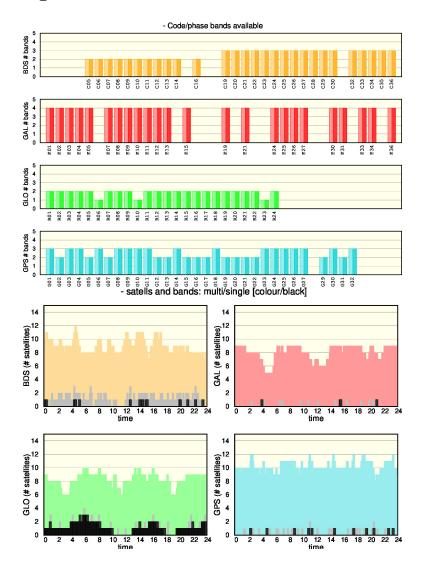
### 4 Signal to Noise Ratio (SNR)



### 5 Code multipath



#### 6 Tracked signals



# 7 Plots for each Satellite and System

